Checkpoint 12 2020

6.05 Identify and locate geographical features of ancient Mesopotamia, including: • Black Sea • Persian Gulf • Euphrates River • Tigris River • Mediterranean Sea • Zagros Mountains

1. What sea is located west of Mesopotamia?

A. Red Sea B. Black Sea C. Dead Sea D. Mediterranean Sea



2. What sea is located north of Mesopotamia?

A. Red Sea

B. Black Sea

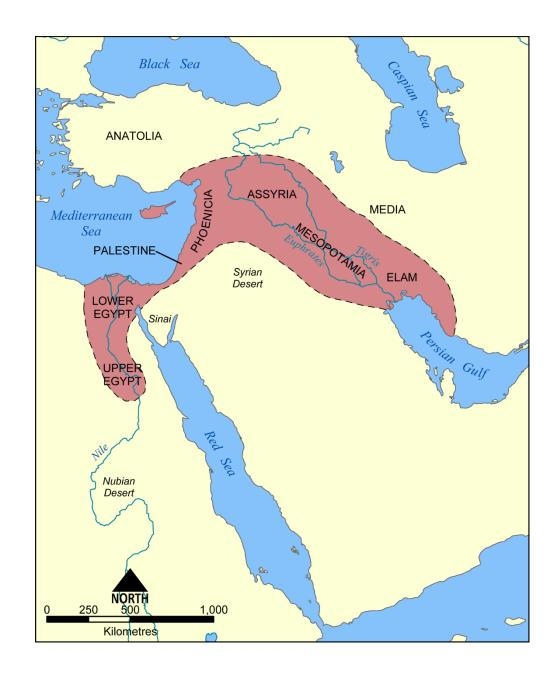
C. Dead Sea D. Mediterranean Sea



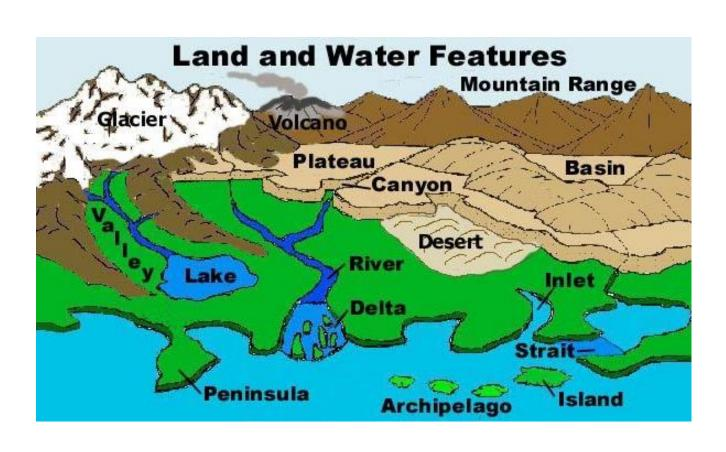


- 3. Mesopotamia means which of the following:
- A. Land between two mountains
- B. Land of the desserts
- C. Land between the rivers
- D. Land of the free

- 4. The highlighted region refers to... -6.8
- a. Middle East
- b. Mesopotamia
- c. Fertile Crescent
- d. Near East



5. What do the terms geographical features refer mean?



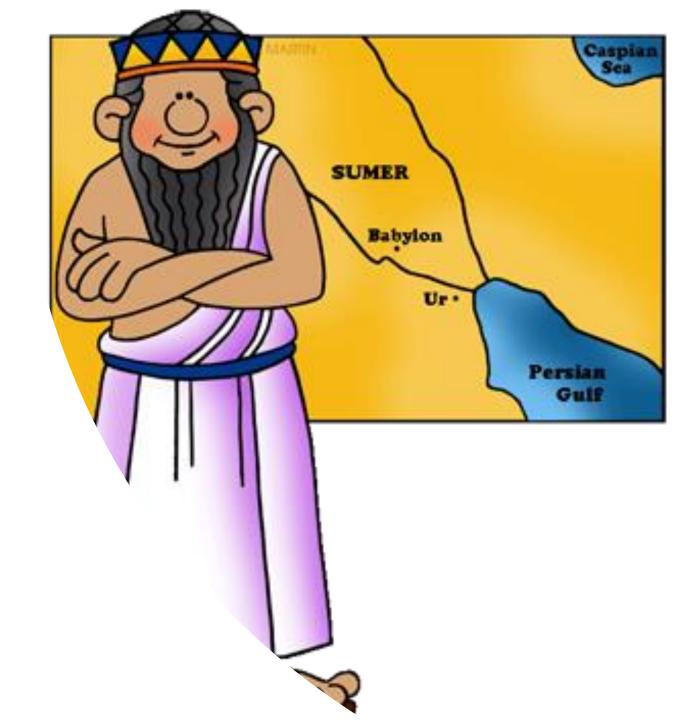
- A. Double feature at a movie
- B. Math terms that refers to geometric shapes
- C. Earth's **physical features**, such as mountains, deserts, rivers, and oceans
- D. Man made objects such as the Eifel Tower, Twin Towers, Golden Gate Bridge, Ziggurats, Pyramids

6. In early civilizations, the first governments

were______.
6.04

A. Monarchies

- **B.** Republics
- C. Democracies
- D. Theocracies



- 7. Canals, dams, and basins are..... 6.04
- a. Innovations used in transpiration
- b. Innovations in metallurgy

c. Innovation that helped created food surplus,

d. Innovation in forging

